

Additional Information

Additional Information Attachments

Ordinary Meeting

Wednesday, 25 January 2023

TABLE OF CONTENTS

ITEM	SUBJECT	PAGE NO
8.1	MOOLOOLABA FORESHORE REVITALISATION STAGE 2 CE MEETING PLACE	ENTRAL

ATTACHMENT 4	ADDITIONAL INFORMATION5
ATTACHMENT 5	ADDITIONAL INFORMATION17
ATTACHMENT 6	ADDITIONAL INFORMATION UPDATE65

Sunshine Coast. | Our region. COUNCIL Healthy. Smart. Creative.

Related Report / Additional Information Request

Meeting:	Ordinary Meeting	Date:	25 January 2023
Requesting Councillor:	Councillor Natoli		
Item:	Mooloolaba Foreshore Revitalisation Stage 2 Central Meeting Place		
Circulation	23 January 2023		
Officer (title):	Principal Urban Design	Approving GE (title)	Group Executive Liveability & Natural Assets

In response to a question raised by Councillor Natoli, please note the following additional information for your consideration.

Question:

Please provide visualisations from in front of the businesses along the Mooloolaba Esplanade.

Response:

The attached images were presented to the community as part of the Phase Three community engagement collateral from 28 September to 25 October 2022.

They provide visualisations from in front of the following buildings and businesses:

- View 4 Mantra Zanzibar Mooloolaba and Syrenuse Apartments Mooloolaba
- View 5 Augello's Restaurant (at end of Brisbane Road)


A further view is being prepared in front of Peninsula Beachfront Resort to be available prior to the Council Ordinary Meeting.

Sunshine Coast Council : Effective 12 October 2020 : Version 1

Form 5









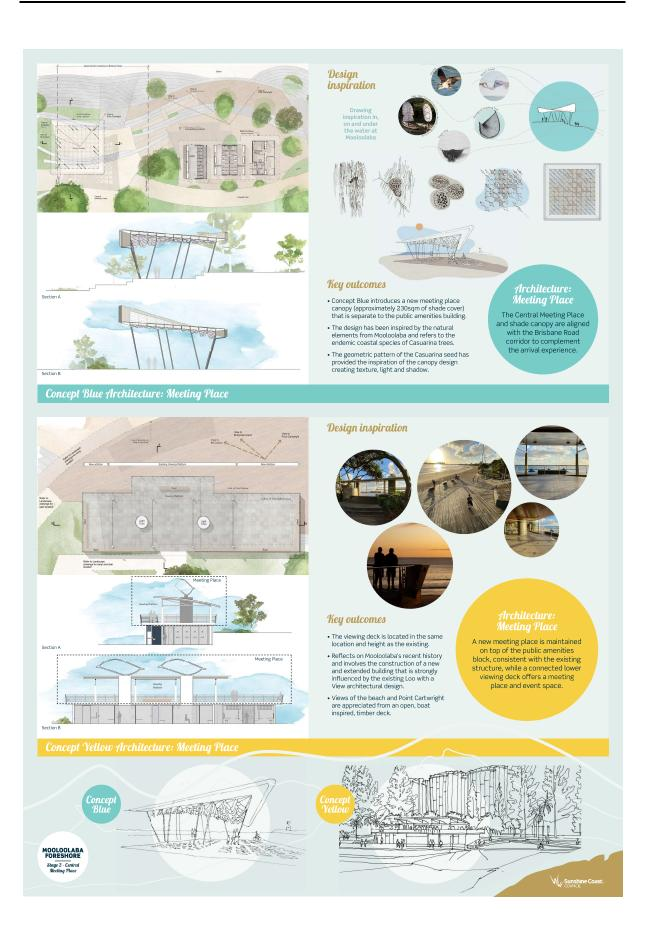












Sunshine Coast. Our region. COUNCIL Our region. Healthy. Smart. Creative.

Related Report / Additional Information Request

Meeting:	Ordinary Meeting	Date:	25 January 2023
Requesting Councillor:	Cr Suarez		
Item:	Mooloolaba Foreshore Revitalisation Stage 2 Central Meeting Place		
Circulation	24/1/2023		
Officer (title):	Principal Urban Design	Approving GE (title	Group Executive e): Liveability & Natural Assets

In response to a question raised by Councillor Suarez, please note the following additional information for your consideration.

Question:

In considering Cr Natoli's proposal to present an Alternative Motion for agenda item 8.1 at January's Ordinary Meeting, I request further information on the petition tabled at the Ordinary Meeting on the 26th May 2022 relating to retaining the Loo with a View and Observation Decks.

How was this petition responded to after being received by Council?

Response:

The petition was formally received by Council as part of the Phase One Community Engagement (April-May 2022) and tabled at the Ordinary Meeting on 26th May 2022.

Council acknowledged the petition in accordance with the correct procedure and responded on 6th May 2022, to Janine Capps the lead petitioner of the Loo with a View Petition. (See attachment 1).

An email was sent from the project team to all Councillors on 31st May 2022 with a copy of Council's response to the lead petitioner, stating the petition will be considered alongside all community feedback from the Phase 1 community engagement (April/May 2022). *(See attachment 2).*

The petition was also mentioned in the 21 July 2022 Council Workshop report and subsequent presentation.

Publicly, the Phase One Community Engagement report, (see attachment 3) was published on council's project <u>webpage</u> in August 2022 and the corresponding <u>media release</u> both make mention to the petition.

The petition requests that:

- 1. Sunshine Coast Council does not move the 'Loo with a View' and 'Observation Decks' from its current location, and
- Council does not demolish the 'Loo with a View' and 'Observation Decks' and that it renovates and refurbishes the current 'Loo with a View' building and amenities in its existing position

Sunshine Coast Council : Effective 12 October 2020 : Version 1

Form 5

Sunshine Coast... | Our region. COUNCIL Healthy. Smart. Creative.

In response to item 1:

The Phase One community feedback and petition specifically led to the development of Concept Yellow, which provides a rebuilt 'Loo with a View' in the same location.

Concept Yellow would locate the new rebuilt facility with extended public amenities building in the same location and same level as the existing Loo with a View, with entry via stairs or disability compliant ramps, set down from the Mooloolaba Esplanade level. This will require construction of a new building that is strongly influenced by the existing Loo with a View architectural design with similar design and functions (public toilets, showers, seating, viewing and meeting areas) while complying with accessibility standards.

In response to item 2:

Further to the 15 September 2022 Council Workshop, refurbishment of the Loo with a View has previously been considered by Council. Two independent engineering and access reports have deemed many components of the 35-year-old Loo with a View building with limited remaining life.

Removing all failing elements of the existing building would mean that only the concrete columns and block walls remain. While these elements have some further 20-year lifespan, refurbishment is not considered economically or environmentally viable with the revitalised foreshore being created with a 50-year future design life.

Therefore, the existing building should be removed and consideration given to new best practice accessible public amenities acknowledging the future 2032 Olympics and Paralympics.

Refer attached process for approval and return to Meeting Management for distribution.

Sunshine Coast Council : Effective 12 October 2020 : Version 1

Form 5

From:	Internet Mailbox Mooloolaba Foreshore Revitalisation
Subject:	Petition received re Mooloolaba Loo with a View
Date:	Friday, 6 May 2022 4:26:57 PM

Dear Ms Capps,

We wish to acknowledge receipt of your petition regarding the Loo with a View as received by the Mooloolaba Foreshore Revitalisation Project Team.

We thank you and your fellow petitioners for your interest in the project and for taking the time to share your thoughts with Council.

Reference to the petition and this feedback will be included and considered as part of the current stage of community engagement ...

With the first stage of community engagement about the Central Meeting Place (which incorporates the Loo with a View) and the Northern Parkland now closed, once all community feedback has been considered, the project team will come back to the community with potential options. It is expected that this will take place by the end of the year. At that time there will be another opportunity for the community to provide further feedback.

As lead petitioner we have added your email details to our database so that we may continue to keep you informed about the project's progress. You may unsubscribe at any time.

Thank you again and we wish you a safe and happy weekend ahead.

Mooloolaba Foreshore Revitalisation Project Team

https://www.sunshinecoast.gld.gov.au/Council/Planning-and-Projects/Infrastructure-Projects/Mooloolaba-Foreshore-Revitalisation-Project

2	Mooloolaba Foreshore Revitalisation Project
	The multiple stage Mooloolaba Foreshore Revitalisation (MFR) project is guided by the Placemaking Mooloolaba Master Plan endorsed by council in December 2015 This exciting project is increasing public beachfront parkland by 40 per cent and www.sunshinecoast.qld.gov.au



To find out more about the Sunshine Coast Council, visit us online at www.sunshinecoast.gld.gov.au. If correspondence includes

personal information, please refer to <u>Council's Privacy Policy</u>. This email and any attachments are confidential and only for the use of the addressee. If you have received this email in error you are requested to notify the sender by return email or contact council on 07 5475 7272, and are prohibited from forwarding, printing, copying or using it in anyway, in whole or part. Please note that some council staff utilise mobile devices, which may result in information being transmitted overseas prior to delivery of any communication to the device. In sending an email to council, you are agreeing that the content of your email may be transmitted overseas. Any views expressed in this email are the author's, except where the email makes it clear otherwise. The unauthorised publication of an email and any attachments generated for the official functions of council is strictly prohibited. Please note that council is subject to the *Right to Information Act 2009 (Qld)* and *Information Privacy Act 2009 (Qld)*.

From:	Internet Mailbox Mooloolaba Foreshore Revitalisation
То:	Cr David Law; Cr Maria Suarez; Cr Jason O"Pray; Cr Ted Hungerford; Cr Christian Dickson; Cr Winston Johnston; Cr Joe Natoli; Cr Peter Cox; Cr Terry Landsberg; Cr Rick Baberowski; Mayor Mark Jamieson
Cc:	Baylee Casper; Lauren Daines; Jamie Franklin; Adam Stewart
Subject:	Copy of response to lead petitioner, Ms Janine Capps re: Loo with a View, Mooloolaba.
Date:	Tuesday, 31 May 2022 10:20:07 AM
Attachments:	6.5.22 Ms CAPPS petition received.msg

Dear Councillors

As per Council procedure, please find attached a copy of the email response sent on 6.5.22 to Ms Janine Capps, lead petitioner of the Loo with a View petition.

The petition has been received by the Mooloolaba Foreshore Revitalisation Project Team and its content, along with all other community feedback received, will be referenced and considered as part of the next stage of community engagement.


Should you have any enquiries regarding the foreshore project's next stage, Stage 2: Central Meeting Place (which incorporates the current Loo with a View) please contact project officers, Jamie Franklin or Adam Stewart. More information about the project can also be found on the webpage below.

Thank you.

Mooloolaba Foreshore Revitalisation Project Team.

https://www.sunshinecoast.qld.gov.au/Council/Planning-and-Projects/Infrastructure-Projects/Mooloolaba-Foreshore-Revitalisation-Project

2	Mooloolaba Foreshore Revitalisation Project
	The multiple stage Mooloolaba Foreshore Revitalisation (MFR) project is guided by the Placemaking Mooloolaba Master Plan endorsed by council in December 2015 This exciting project is increasing public beachfront parkland by 40 per cent and www.sunshinecoast.qld.gov.au



To find out more about the Sunshine Coast Council, visit us online at <u>www.sunshinecoast.gld.gov.au</u>. If correspondence includes personal information, please refer to <u>Council's Privacy Policy</u>. This email and any attachments are confidential and only for the use of the addressee. If you have received this email in error you are requested to notify the sender by return email or contact council on 07 5475 7272, and are prohibited from forwarding, printing, copying or using it in anyway, in whole or part. Please note that some council staff utilise mobile devices, which may result in information being transmitted overseas prior to delivery of any communication to the device. In sending an email to council, you are agreeing that the content of your email may be transmitted overseas. Any views expressed in this email are the author's, except where the email makes it clear otherwise. The unauthorised publication of an email and any attachments generated for the official functions of council is strictly prohibited. Please note that council is subject to the *Right to Information Act 2009 (Qld)* and *Information Privacy Act 2009 (Qld)*.

MOOLOOLABA FORESHORE Revitalisation

Mooloolaba Foreshore Revitalisation Stage Two – Central Meeting Place

Community Engagement Report Phase One: Have your Say (March – May 2022)



Mooloolaba Foreshore Revitalisation - Stage Two

Acknowledgment of Traditional Custodians

Sunshine Coast Council acknowledges the Kabi Kabi people and the Jinibara peoples and recognises that the Sunshine Coast local government area has always been a place of cultural, spiritual, social and economic significance to its Traditional Custodians.

Council is committed to working in partnership with Traditional Custodians and the First Nations community to support self-determination through economic and community development.

Acknowledgements

Council wishes to thank all contributors for their involvement in the development of this document, including the Sunshine Coast community, stakeholders and visitors to the region.

Project sponsor and partners

Project sponsor: Liveability and Natural Assets Project teams: Design and Placemaking Services and Major Projects and Strategic Property

Document control

Revision A	Date 18.08.2022	Details Phase 01 release	Authorised SCC DPS

Disclaimer

Information contained in this document is based on community and stakeholder feedback obtained through formal community engagement undertaken by Sunshine Coast Council between March and May 2022 as part of the Mooloolaba Foreshore Revitalisation project.

All figures and diagrams are indicative only and should be referred to as such.

Although the report may not capture all responses in detail, the views and suggestions collected are acknowledged and summarised without bias, and key themes collated to help inform how council progresses the project, in alignment with community interests.

While the Sunshine Coast Council has exercised reasonable care in preparing this document it does not warrant or represent that it is accurate or complete. Council or its officers accept no responsibility for any loss occasioned to any person acting or refraining from acting in reliance upon any material contained in this document.

© Sunshine Coast Regional Council 2022.

Sunshine Coast Council[™] is a registered trademark of Sunshine Coast Regional Council.

Community Engagement Report – Phase One

Contents

	About this report	4
1	Project overview, Purpose and Engagement phases	5
	Engagement snapshot	6
	Participation snapshot	7
Engagement	What we've heard so far	8
Summary	Key values important to the community	9
Summary	Next steps	10

Project context	12
Engagement approach	
Phase One overview	12
Participation results (by activity)	14
Demographics analysis	14



Background

Detailed survey results	16
Key themes (based on survey responses)	18
What was being talked about amongst	
the community? - Word Cloud	20

A Phase One — 'Have your Say': Engagement activities B Phase One — 'Have your Say': Promotional materials

Mooloolaba Foreshore Revitalisation - Stage Two



About this report

This report is intended as a summary of the feedback received from community and key stakeholder groups engaged by Sunshine Coast Council (council) as part of Stage Two works of the Mooloolaba Foreshore Revitalisation project.

The purpose of this recent engagement is to discuss two specific elements of the 2015 *Placemaking Mooloolaba Master Plan* (the Master Plan) and 2019 Detailed Design that have been impacted by social and environmental change, and hence council feel it is necessary to engage again to better understand the current interests of the community.

Council engaged the community seeking feedback on the:

1. Central Meeting Place; and

2. Cove Kiosk in the Northern Parkland.

Cove Kiosk, Northern Parkland

As part of Phase One engagement, the community was asked about food and drink outlet options for the recently completed Northern Parkland but there was no clear outcome based on the community's feedback.

The options surveyed include a permanent kiosk, a cafe, a licensed cafe, or pop-up food trucks on a temporary basis.

Further investigations will now take place to determine what could occur for any potential food and drink options for this section of Mooloolaba's foreshore.

This will include feasibility investigations regarding operational logistics, provision of utility services, environmental factors and discussions with the relevant regulatory bodies.

Council will continue to keep the community informed.

Community Engagement Report – Phase One

Project overview

Background

The Mooloolaba Foreshore Revitalisation project is a multistaged placemaking project being delivered over several years.

The project is a key public realm initiative identified by the Master Plan, which council adopted in December 2015.

The Master Plan proposes revitalisation of Mooloolaba Foreshore (amongst many other initiatives across the whole of Mooloolaba) to create a world-class destination.

Previous community engagement

The Master Plan was the result of extensive community engagement involving over 3,000 participants from 2012-2015.

Feedback received identified the following key values and priorities for the future of Mooloolaba foreshore:

- significant value is placed on the beach
- the identity of the locality is enshrined in the beach and its associated healthy lifestyle
- a desire to enhance access to the beach and provide supportive family-friendly facilities
- a desire for improved car parking provision
- a desire to see more shade, trees and public amenities along the foreshore and Esplanade.

The draft Master Plan received a very high level of community support (82%) and was adopted by council in December 2015. Community support included the following foreshore initiatives:

- 87% support for the vision
- 82% support for the revitalisation of the foreshore and creation of additional 40% parkland
- 84% support for creating a wide, continuous waterfront promenade with community, cultural and event destinations, including new event space, adventure playground, kids water play space and more activity areas with barbecues.

Purpose

As some time has passed since endorsement of the 2015 Master Plan and 2019 Detailed Design, council considers it necessary to engage the community to seek current views and opinions in relation to Mooloolaba's foreshore.

This need is attributed to significant social and environmental change that has occurred in the region since planning and detailed design was undertaken for Mooloolaba foreshore. Key drivers of change include the global pandemic, climate change (rising sea level and frequency of major storm events), and recent engineering condition reports.

This community engagement will assist council understanding the community's views when deciding how the future Mooloolaba Foreshore Revitalisation works progress.

Engagement phases

Council will undertake the following community engagements:



Phase One: Have your say! (complete)

Initial engagement occurred from March 30 to May 4, 2022, where council invited the community to 'Have your Say' on the Central Meeting Place to help determine the key functions and public amenity facilities within this precinct (which encompasses the existing Loo with a View).

Feedback received from Phase One engagement will assist council to develop informed design concepts for the Central Meeting Place.

Phase Two: What we heard

A summary of feedback received in Phase One for the Central Meeting Place will be shared with key stakeholders and the community whilst consultants develop design concepts for the Central Meeting Place.

Phase Three: Share your thoughts

As a future phase of community engagement, council will come back to the community with multiple design concepts for the Central Meeting Place. The community will have an opportunity to review the concepts and provide feedback to assist council with determining the preferred outcome.

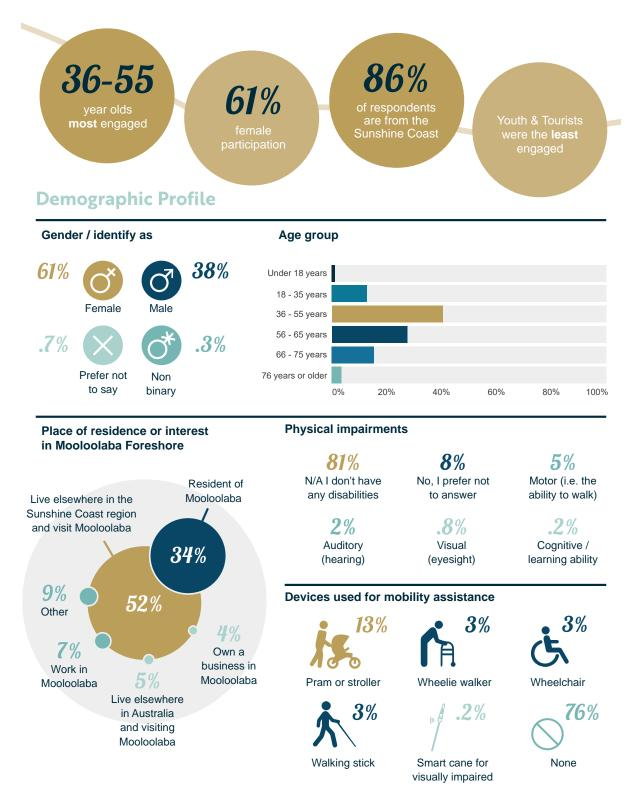
Phase Four: Keeping you informed

Once council has supported an agreed outcome for the Central Meeting Place the final design will be announced to the community and council will continue to keep the community informed as Stage Two progresses.

5			Mo	oloolaba <u>Fore</u> s	shore Revitalisation — Stage Two	
Engagement snapshot						
Engagement snapsnot						
	5 weeks of engagement (30 th March – 4 th May, 2022)		7 'Walk the street' day to chat with local traders and businesses		1110 advertisements placed in various media spots (print, social media, radio, and signage)	
	2 community drop-in sessions		12 key stakeholder group one-on-one interviews		1016 visits to Mooloolaba Foreshore Revitalisation website	
	15 social media posts/ads		52,438 views on council's social media posts (Facebook, Instagram, Twitter and LinkedIn)	Î	8683 post engagements (the number of reactions, likes, comments, saves, interactions and shares)	
	846 emails to Mooloolaba Foreshore Revitalisation project-update subscribers	R	11133 [†] online 'Have your Say' surveys completed	<u>- Ö</u>	7333 comments made via the survey	
)。)。)。)。)。)。	802 new subscribers to the project email for updates		5448 comments made on council's social media posts (additional 1,491 interactions on third party channels)		1039 signatures on a petition opposing the removal of the Loo with a View and observation decks	
	ndix A for copies of the naterials used in Phase Or	ne.	† 1082 validated responses (49 responses were deemed inval	id submissions,)	

Community Engagement Report – Phase One







Central Meeting Place

Residents and visitors were asked about the functions and facilities they value in the Central Meeting Place, which encompasses the Loo with a View.

The existing Loo with a View has been a recognised part of Mooloolaba's foreshore for over 25 years. The building is located on the Mooloolaba foreshore, near the Brisbane Road arrival point and comprises public amenities including toilets and showers, public seating, a viewing and event deck and local artworks. Its design is based on a boat, recognising Mooloolaba's strong nautical heritage.

Recent independent engineering and access assessments have revealed that the ageing Loo with a View building does not meet current Universal Access (People with Disability Access) requirements, or modern sustainable building design standards, and is subject to the escalating impacts of climate change. The assessments deemed multiple areas of the Loo with a View are 'beyond repair'.

For these reasons, the Central Meeting Place area has been prioritised for the next stage of construction in 2023/2024, and council is exploring ideas for the precinct's future.



Survey questions

Council would like your feedback to help determine what functions and facilities residents and visitors value in the Central Meeting Place (the area which encompasses the Loo with a View).

Survey feedback

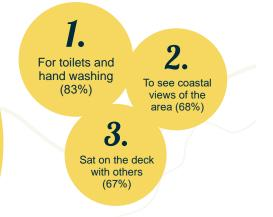
Priority outcomes:

- Access for all users (92%)
- 2. Access to an area with views of the ocean and bay (90%)
- **3.** A place to sit and to meet friends in all seasons (89%)
- **4** Public safety (86%)

5. A meeting place (75%).

Top uses of the existing Loo with a View:





Community Engagement Report — Phase One

Key values impo<mark>rtant to</mark> the community

'Have your Say' Community Feedback

Phase One Engagement — Mooloolaba Foreshore Revitalisation (Stage Two)

Main Themes

The here for Mooloolaba is the beach."

Be inclusive, sare and accessible to all. A place to meet, gather and sit.

TRAN INTER SHI



Maintain and enhance the views to the ocean and Point Cartwright. Important to integrate of Aboriginal and Torres Strait Islander people.**

Other themes

Reap the amenites where it is they're conveniently close to the flagged area of the beach.



Incorporate a Visitor Information Centre to help promote tourism across the Sunshine Co<mark>ast region.</mark>



Concern for sustainability, particularly increased rubbish generated from takeaway packaging.



Keep the existing location but refresh the precinct with modern, accessible amenities.



Protect the environment and keep it natural with trees and grass.



Incorporate public art that is an attraction and enhances Mooloolaba (e.g. sculpture trail, interactive, educational and interpretive).



Maintain an important landmark and icon of the Sunshine Coast.



More community events and activation are needed.



Provide more shade and shelter.

* Themes were derived from a count of repeated feedback topics taken from a collective review of all stakeholder interviews and the 700+ comments provided via council's Phase One: Have your Say survey.

** Image credit: Lyndon Davis, The Lore of the Land (detail), 2018. Sunshine Coast Art Collection.

Increase the amount of open green

space and park furniture (i.e. BBQs.

bins, seats, shelters, bike racks,

water refill stations).

Next steps

Council will consider feedback received from all phases of community engagement to assist with determining preferred outcomes for the Mooloolaba Foreshore Revitalisation project.

Central Meeting Place

Council will consider all community and key stakeholder feedback to assist with informing the development of design concepts for the Central Meeting Place.

Consultants will be provided with community and stakeholder feedback, and will apply the key themes identified as design principles when developing multiple design concepts.

These concepts will be developed, analysed and tested against several criteria, including:

- Sunshine Coast Design Principles
- universal and equitable access requirements to meet best practice and current Disability Discrimination Act requirements
- environmental impact and flood/tidal inundation
- · sustainability and resilience
- whole-of-life cost (50 years)
- value for money.

Council will invite the community to future engagements to seek further feedback on the design concepts to be developed for the Central Meeting Place.

It is anticipated that design concepts will be on public exhibition later in 2022 (targeting September / October), for community feedback.

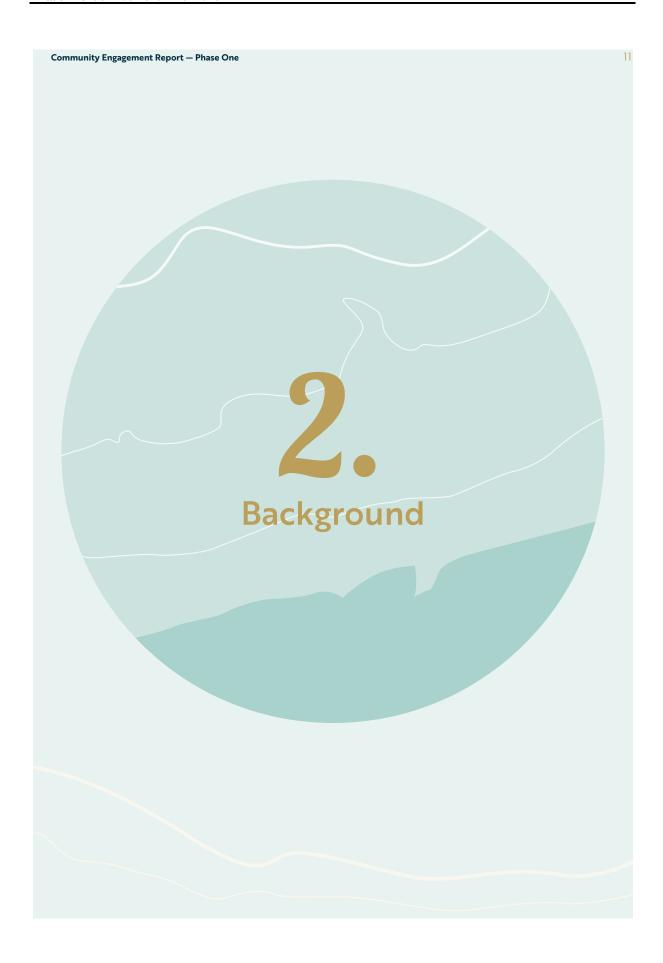
Following this engagement, all feedback will be considered in preparing the final design concept to be presented to council for their consideration in the following months.

Approvals

Subject to council approval, a preferred design and its associated documents will also be submitted to the Queensland Government's State Assessment and Referral Agency (SARA) for their consideration and approval. Noting the preferred design concept may need to change to gain the necessary approval.



Existing Mooloolaba Loo with a View



Mooloolaba Foreshore Revitalisation - Stage Two

Project context

About the Master Plan

The Mooloolaba Foreshore Revitalisation project is a multistaged placemaking project being delivered over several years by council in conjunction with public and, potentially, private partnerships (where appropriate).

The project is a key public realm initiative identified by the *Placemaking Mooloolaba Master Plan* (the Master Plan), which council adopted in December 2015.

Mooloolaba Foreshore Revitalisation project

After the Master Plan was endorsed, council engaged an external team of specialist consultants to develop the Master Plan into a detailed design for the entire foreshore. The design process spanned several years (2016-2019).

The detailed design for Mooloolaba foreshore was publicly released in August 2019.

Delivery of the Mooloolaba Foreshore Revitalisation project will benefit Mooloolaba and the Sunshine Coast region by enabling locals and visitors to enjoy the natural landscape environment and experience a range of enhanced settings including pedestrian and cycle connections, improved access for people of all ages and abilities, and the creation of new family-friendly parkland and recreation spaces.

Staging and precincts

The Mooloolaba Foreshore Revitalisation project covers an extensive area that is complex in nature with significant costs and time associated with its delivery.

For those reasons, council plan to stage its delivery.

The staged revitalisation of Mooloolaba's foreshore has been separated into four precincts:

- Stages One A and B, Northern Parkland has funding committed and is currently under construction (completed in June 2022)
- Stage Two, Central Meeting Place (current) has funding committed and the early planning phase is underway, with expected construction in 2023-24
- · Central Parkland (timing to be determined)
- Southern Parkland (timing to be determined).

Engagement approach

Engagement for Stage Two of the project is targeting feedback from a range of Mooloolaba foreshore users, including local residents and traders, the Sunshine Coast community, special interest groups, visitors and tourists.

In line with the recommendations of the International Association for Public Participation (IAP2), several consultation methods will be employed to ensure the community and key stakeholder groups are suitably engaged and provided with an opportunity to participate in the process.

The primary method of capturing feedback will be the use of online surveys, as well as, other interactive techniques, to ensure everyone has a chance to participate. Other techniques may include one-on-one stakeholder group interviews, 'walk and talk' days held with local businesses, and regular community drop-in sessions in Mooloolaba.

Engagement materials include background information to provide a concise overview of this long-term project, including an historical timeline of the project's evolution, outcomes of the 2012-2015 master planning process, details about the current condition of the Loo with a View facility, and details about food and drink outlet options proposed in the Northern Parkland.

All feedback received from the stakeholders identified has been considered with the broader community feedback in preparing the key values and themes outlined in this document.

Refer to the Appendices to see communications materials used to promote Phase One engagement activities.

Phase One overview

Promotions

Radio broadcasts, newspaper articles, social media campaigns (Facebook, Twitter and LinkedIn), online blogs and forums promoted the engagement period. A range of print, digital and broadcast media were also used to bring awareness and encourage participation via the online 'Have your Say' survey.



Community Engagement Report – Phase One

Media platforms used and results

- Social media campaigns had a reach of 498,960 interactions across all media channels. Comment moderation directing people to complete the survey on council's website was necessary and carried out by council's Communication Branch.
- Facebook provided the best outcome in terms of reach and comments made, with social media posts viewed 385,044 times across the three main channels.
- Most engaged demographic was individuals aged 50+ years old and Sunshine Coast residents.
- Ads targeting tourists from outside of the region had the lowest click rate.

Stakeholder interviews

During Phase One engagement, council invited 12 key external stakeholder groups from the Mooloolaba area to attend oneon-one interviews. As representatives of the community, the following stakeholder groups/organisations were invited:

- Kabi Kabi peoples
- Mooloolaba Chamber of Commerce
- Mooloolaba Initiative & Activation Group
- Beach Matters
- Mooloolaba Police
- · Mooloolaba Surf Lifesaving Club
- Mooloolaba Spit Association
- · Alexandra Headland Community Association
- · Architects for Resilient Communities Sunshine Coast
- Briometrix Mobility Mapping specialists
- Sunshine Coast Access Advisory Network (SCAAN)
- Fiona Simpson MP
- Tourism and events (Visit Sunshine Coast, Mooloolaba Triathlon and Ironman, and New Years Eve).

Interviews included a presentation to introduce the project and provide relevant background information, and time allowed for questions and open dialogue.

Conversations were also had with Councillors, the Project Control Group and Senior Management, and other key internal stakeholders, including:

- Civil Asset Management
- Environmental Operations
- Property Management
- · Parks and Gardens
- Other interested stakeholders (e.g. Communication Branch).

Community drop-in sessions

Two drop-in sessions were held during Phase One, both occurring on Saturdays (April 9 and 23, 2022) in the early morning (7:30am - 11am) along Mooloolaba Foreshore.

The sessions held reflect the recommendations of the International Association for Public Participation (IAP2).

Local venues were chosen for the drop-in sessions to ensure the community had the ability to visit and see the components council were consulting on.

Drop-in stations were established in the plaza area opposite the Loo with a View on Mooloolaba Esplanade and a second station located at the entry/exit of the new boardwalk from the Northern Parkland as it lands atop Alexandra Headland. Wet weather, however, hindered the second station on Alexandra Headland being established on the first event day (April 9).

Large, A1 full-colour posters were displayed at both drop-in stations and sessions to provide relevant project information and a QR code linking attendees to the 'Have your Say' survey.

Several council officers and external consultants were present on both days to answer questions from the community.

Survey

The Phase One online 'Have your Say' survey was accessible for 35 days (the entire 5 week period of Phase One). The survey was presented in two parts to separate questions on the Central Meeting Place from those on the Cove Kiosk, with a total of 18 multi-choice, value-based questions asked. The main survey questions asked were:

- When thinking about the Loo with a View and its facilities, how have you used this area in the past 12 months?
- Thinking about the public amenities and facilities in the Central Meeting Place, I would like to see...?
- Have you visited the Northern Parkland (i.e. the new boardwalk, viewing platform and grassy area) since late last year?
- Thinking about the food and drink outlet options for the Northern Parkland I would like to see access to...?
- How important is access to food and drinks in the Northern Parkland area?

The remaining questions asked participants for personal details to assist council in working out the mix of views from foreshore users, and to assist with quality control.

Other submissions

Council did not call for formal written submissions, as the engagement approach for Phase One engagement encouraged the community to provide feedback via the online survey. Other submissions were, however, received and have been reported. This included 16 written submissions tendered by email to council email accounts. All informal submissions were from individuals from the local community.

A petition with 1039 signatures was lodged to council for consideration during the Phase One engagement period. The petition opposes the removal of the Loo with a View and observation decks from its current location, and requests that council does not demolish the Loo with a View and observation decks, and that it renovates and refurbishes the current Loo with a View building and amenities in its existing position.

Any petitions received will be considered as part of normal community engagement feedback processes.

Mooloolaba Foreshore Revitalisation - Stage Two

Participation results (by activity)

Activity	
PR stories (print, digital and broadcast)	29 (non-paid)
SCC social media paid ad sets	10
Digital banner ads (on OurSC and SCN)	8
Print ads in My Weekly Preview	4
Radio ads on 104.9 Sunshine FM	36
Corflute engagement signage boards	12
Partner placements (e.g. VisitSC EDMs)	2
Views on social media (SCC channels only, paid and organic)	52,438
Comments on SCC social media posts	548

Activity	
Comments on third party social media pages	1491
Drop-in events	2
Emails sent to existing subscribers to Mooloolaba Foreshore Revitalisation database	846
New subscribers to Mooloolaba Foreshore Revitalisation database	802
Key stakeholder groups interviewed	12
Survey submissions	1133
Informal submissions	16
Petition (signatures on submission)	1039
Webpage visits	1016

Demographics analysis

Gender

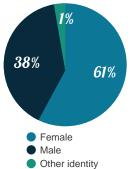
Feedback received via the online survey resulted in higher than anticipated participation from females.

This reflects the Australian Bureau of Statistics (ABS) 2021 Census Data, where a slightly higher percentage of females (51%) of the 12,443 residents living in the Mooloolaba - Alexandra Headland area.

A majority of participants from these age groups is reinforced by the forecasted population increases in the region over the next two decades. Council's Environment and Liveability Strategy says that forecasted population increases will be mostly those aged 75 years and over, and those 40-54 years (i.e. more established families)1.

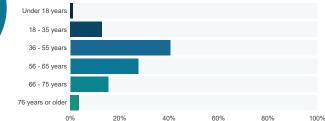
A lower rate of young participants (less than 1%) than anticipated occurred in this first phase of engagement. There is a lower proportion of persons aged under 18 years in Mooloolaba - Alexandra Headland area. Future engagements should seek to capture more youth opinions on the design concepts presented to the community.

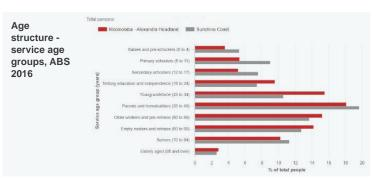
Service age groups used by the ABS indicate the typical life stages of the population. In the Mooloolaba - Alexandra Headland area there is higher proportions of tertiary aged residents (18 to 24) and older residents (over 50)². When planning future public realm outcomes, this data may provide an indication of the levels of demand and types of services needed, based on different stages in life.



Age

Older individuals (over the age of 56 years) accounted for almost half (46%) of survey participants. This was closely followed (40%) by middle-aged respondents (36 to 55 years).





Population change

An increase of interstate migration to Queensland in March 2021 saw 104,100 people move to the state in the three months leading into that quarter. This was an increase of 19% more than the preceding March 2020 quarter, and equated to the highest rate of interstate migration observed for a March quarter since 1996. Furthermore, this record-breaking increase does not account for the likely increase of migration for the March 2022 quarter, which is expected to exceed 2021 statistics1 due to the global pandemic and relaxation of restrictions.

There are potential implications (such as a swing in community values) as a result of the significant population growth and change in demographic composition on the Sunshine Coast in the past 12 months to two years.

Sunshine Coast Council, Environment and Liveability Strategy
 Sunshine Coast Council Community Profile, URL: https://profile.id.com.au/sunshine-coast/service-age-groups?WebID=290, accessed: 10/05/2022

3 Sunshine Coast News, URL: https://www.sunshinecoastnews.com.au/2021/05/06/coast-faces-population-surge-like-never-seen-before/, accessed: 10/05/2022

Sunshine Coast Regional Council

OM Attachment Page 35 of 70



16

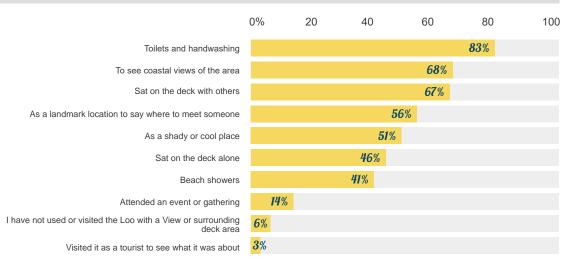
Mooloolaba Foreshore Revitalisation - Stage Two

Detailed survey results

An online survey collected information on what functional aspects are important to the community for the Central Meeting Place.

Central Meeting Place precinct

How the community has used the Loo with a View and its facilities in the past 12 months



7% of respondents made a comment* about other ways that they have used the facilities...

An important spot to take photographs:

- "As a professional photographer, I have used this location as a backdrop for many published works"
- "Used it as a photo to share to friends overseas of our cool landmark, used it as a location to escape the rain in the early morning and still work out, used it to enjoy a coffee with friends and watch the sunrise in the rain. PLEASE don't remove it or change it."

Specific features that some would like to see retained:

- "I have lived here 46 yrs & love the Loo with a View. Design is still modern year on & functional. Make all changes flow with nature."
- "Great to see historic old photos on the top level."
- "When the piano was there for a short time, I would take my daughter there to play. People would stop to listen to her play, drink their coffee and chat. It is a great place to seek shelter when it rains. Also a great spot for lunch or a break from work. Please refurbish this building and leave it where it is. It is also extremely convenient to the flagged area of the beach."

Specific features that some would like to see retained – as a shelter from the elements:

- "Used it as shelter from rain while walking my dog. It is important to provide shaded/roofed areas to protect from weather."
- "Utilising the covered tables from the sun and rain 3-4 times per week. There should be more of the tables that are covered like the current surf board tables. It is important to have covered tables close to the foreshore without any paths or foot traffic between the covered tables and the coastline and aspect. Retain the trees and natural shade."

But, in the eyes of some, it needs to change, or is not fit for purpose:

- "Eyesore blocking sea view and vista."
- "I use it everyday to change after swimming it's horrible and I use the chairs and benches for stretching exercises."
- "Not used the deck when others are smoking, fighting, skating or large groups gather for alcohol drinking."
- "It could be upgraded to accommodate today's regulations with as much as possible for a natural entry to the beach."

An important meeting place:

- "Important to have a 'free' meeting place... more than enough restaurants Also critical to have free amenities in proximity to main beach and central to shopping precinct."
- "A meeting place that is obvious and well known when friends are visiting the area who are not familiar with the area."

A facility used for exercise or those involved with sports:

 "I run the beach volleyball activities, so these facilities are frequented by me and others."

* These comments should not be read as a full summary of responses, only an indication.

Community preferences for public amenities and facilities in Central Meeting Place

Q: Thinking about the public amenities and facilities in the Central Meeting Place I would like to see...

	ongly agree	disagree	in between	agree		strongly agree
	1	2	3	4		5
					Avera	ge
the design to ensure access for all users (e.g. people using prams, mobility walkers or wheelchairs, or are vision impaired)	92% agre	e/strongly agree			4.5	
access to an area with views of the ocean and bay	90% agre	e/strongly agree			4.5	
a place to sit and to meet friends in all seasons	89% agre	e/strongly agree			4.5	
design to consider public safety	86% agre	e/strongly agree		4.	3	
design to act as a meeting place	75% agre	e/ <mark>strongly agree</mark>		4.0		
design to make a landmark statement that attracts visitors	68% agre	e/strongly agree		3.9		
have some views of the ocean from across street	67% agre	e/strongly agree		3.9		
main Central Meeting Place on Foreshore to make a distinctive design statement	62% agre	e/strongly agree		3.7		
a multi-purpose area to hold small to medium size events (as offered at Loo with a View site)	60% agre	e/strongly agree		<mark>3.7</mark>		
to see public art incorporated into this location	56% agre	e/strongly agree	3.0	5		

The community strongly agree that accessibility and inclusivity are fundamental, as is maintaining views to the ocean and providing a place to sit and meet with friends.



18

Mooloolaba Foreshore Revitalisation - Stage Two

Key themes (based on survey responses)

Phase One engagement sought community feedback on how they currently use existing facilities located in the central area of the foreshore (encompassing the Loo with a View), what its key functions are, and what values are most important to them. Feedback collected from the survey, key stakeholder interviews, and informal submissions were analysed to identify key themes.

This information provides council with an indication of common community interests and concerns. The key themes identified could be considered as fundamental design principles to consider when developing design concepts for the Central Meeting Place.

Values important to the community



Inclusive, safe and accessible by all

Feedback received from the first phase of engagement indicates that the community strongly supports an inclusive and accessible outcome for Mooloolaba foreshore, and particularly the need for clean and modern public amenities in the Central Meeting Place.

The community feels strongly about improving public spaces to be more inclusive by providing accessible toilets and change facilities, equitable access along the foreshore and to the beach, selecting suitable materials, and the design of park furniture. This includes other modes of transportation, such as prams/strollers.



A place to meet, gather and sit

The community feel the primary function of the existing Loo with a View is a central meeting place and viewing location. The community also feel strongly that the facility should carry on as a place to sit, relax and appreciate the view. Its central location and the distinctive presence of the existing structure are important elements that assist with wayfinding, particularly for visitors.

Retaining the current location for its close proximity to the flagged section of Mooloolaba beach was also a common theme, with some individuals concerned that moving the public amenities further away would be too far for some to walk.

Many also feel it is important for council to prioritise sustainability and minimise the cost expended to revitalise the existing structure. Cost comparisons of design concepts to be presented were also requested by many.



Maintaining an icon for Mooloolaba

"The hero for Mooloolaba is the beach."

The terms 'landmark' and 'iconic' were frequently mentioned in the feedback received. These terms were used by many respondents who expressed concern or an objection to the demolition or relocation of the Loo with a View. Many feel it has historical and cultural importance for the Sunshine Coast and would like to see it retained and refurbished.

On the contrary, a common theme in the feedback was the opinion that the true hero for Mooloolaba is the beach. The unique natural characteristics of the place are the real drawcard, and those elements are what should be celebrated and highlighted as "...it's more than just a public toilet block with a view."

Regardless, the community feels strongly that the role of the Central Meeting Place is to provide an accessible meeting place for the community, in its current location, and in a manner that is distinct and befitting of Mooloolaba as a world-class destination.

Further, many in the community feel this is an important opportunity to incorporate Aboriginal history, names, art and cultural practices to further enhance visitor experience, interpretation of the local area, and promote tourism.







Views to the ocean

Preserving views to the ocean from the Central Meeting Place is very important to the community. Feedback received indicates that people value Mooloolaba's outstanding natural beauty and appreciate the ability to visit the foreshore and take in the view from a weatherproof vantage point.

Another common theme was people's desire for future foreshore structures to complement the natural landscape and be permeable so to maintain open views through the building from the Esplanade to the ocean and to capture vistas of Point Cartwright.

Protect the environment

A common theme in the feedback received indicates the community is concerned for the environment and the impacts of climate change. Many people appealed to council to ensure that future outcomes are holistic, blend-in with the landscape, and are sustainable to help protect Mooloolaba's natural assets and beauty.

The community also expressed strong support for incorporating more family-friendly grassy open spaces that are naturally shaded, and placed importance on protecting existing trees/ vegetation and adding more native plantings, particularly to soften and balance any foreshore protection measures.



Events and activation

Many people feel that more diverse community-focused events are needed to help activate Mooloolaba and that the Central Meeting Place and Northern Parkland precincts should both build-in capacity to host smaller, more intimate events, such as weddings, busking, and entertainment other than sports events. Further, the community encouraged pop-up events that would help to attract locals and be compatible with the offering of existing businesses to avoid impacting trade.

There was support for more night-time activation and that the foreshore would benefit from increased public lighting to improve safety and the ability to hold events or visit in the evening.

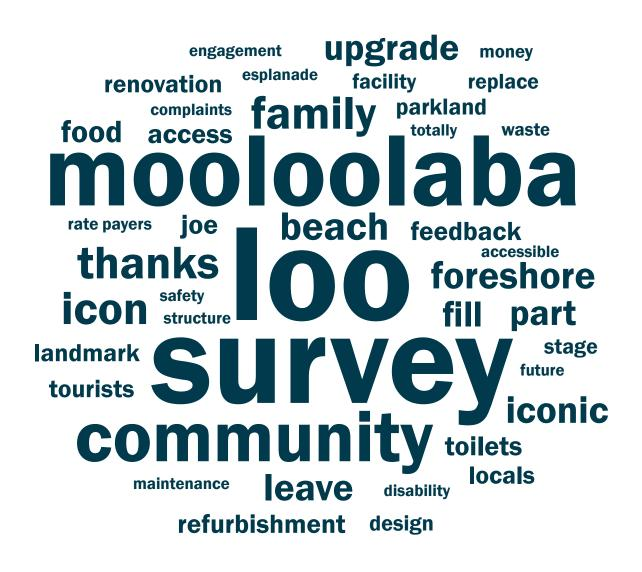
Some feel a Visitor Information booth in the Central Meeting Place and public art along the foreshore would improve visitor experience and help promote the region.

20

Mooloolaba Foreshore Revitalisation - Stage Two

What was being talked about amongst the community?

Below is a word cloud representing the main topics being talked about amongst the community, as observed on council's social media channels during the Phase One engagement period. The key words were observed in response to council's posts about Stage Two and the Central Meeting Place.

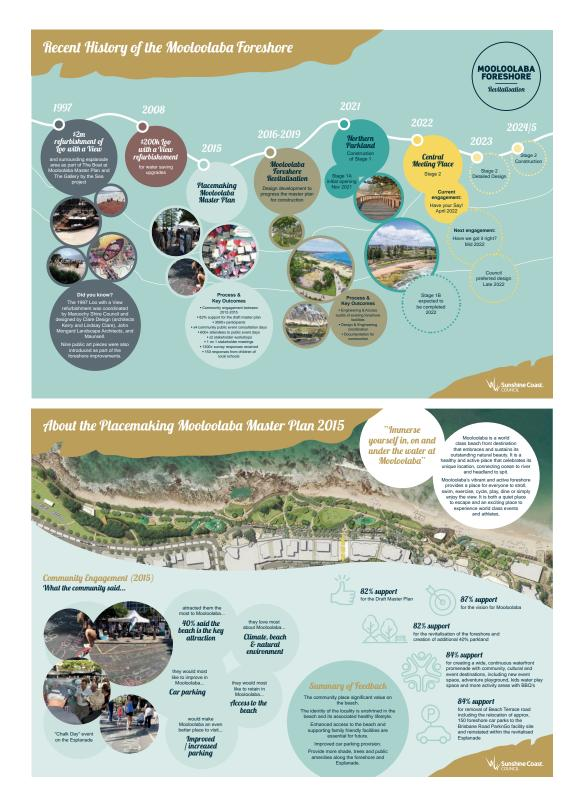


Appendix A

Phase One 'Have your Say': Engagement activities

- Presentation material (A1 poste
 - Have your Say survey
 - Photos from drop-in events

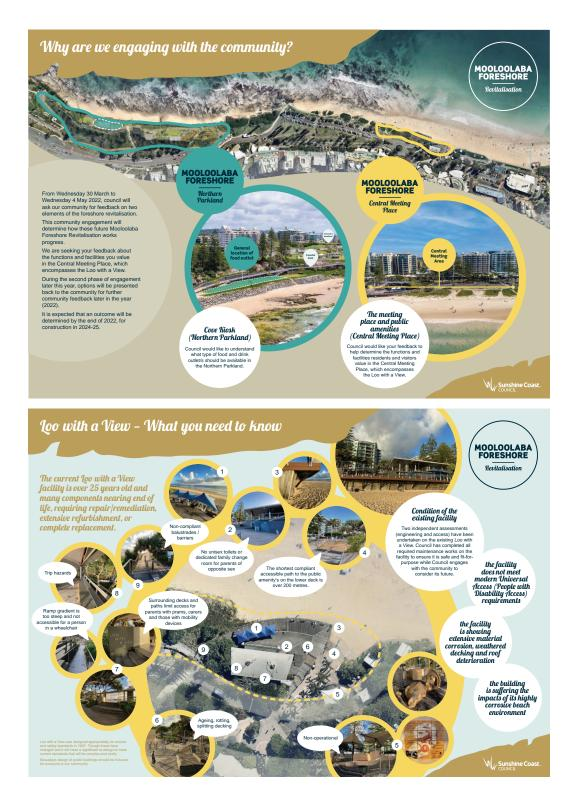
Phase One 'Have your Say': Engagement activities — Presentation Material (Al Posters)



Phase One 'Have your Say': Engagement activities — Presentation Material (A1 Posters)



Phase One 'Have your Say': Engagement activities — Presentation Material (A1 Posters)



Phase One 'Have your Say': Engagement activities — Presentation Material (A1 Posters)

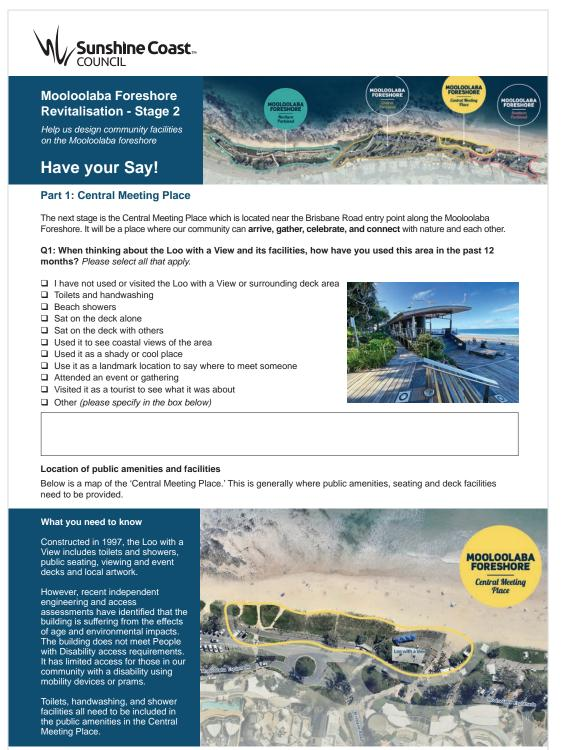




Phase One 'Have your Say': Engagement activities — Presentation Material (Al Posters)



Phase One 'Have your Say': Engagement activities — Have your Say survey



Page 1 of 4

Phase One 'Have your Say': Engagement activities — Have your Say survey (continued)

Q2: Thinking about the vision for Mooloolaba as a world class beach front destination, how important are the following considerations in this location? To what extent do you agree or disagree with the following?

Thinking about the public amenities and facilities in the Central Meeting Place I would like:

		_			
	Strongly disagree	Disagree	In between	Agree	Strongly agree
to have access to an area with views of the ocean and bay					
to have a place to sit and to meet friends in all seasons					
a multi-purpose area to hold small to medium size events (as currently of- fered at the Loo with a View site)					
to have some views of the ocean from across the street					
to see public art incorporated into this location					
the design to ensure access for all users (e.g. people using prams, mobility walkers or wheelchairs, or are vision impaired)					
the design to consider public safety					
the design to act as a meeting place					
the design to make a landmark state- ment that attracts visitors					
the main Central Meeting Place on the Foreshore to make a distinctive design statement					

Part 2: Food and drink options in the Northern Parkland

The Northern Parkland includes a boardwalk, a viewing platform and a grassed area with more parkland to come. As a result, more people will be using this area.

The image below shows the general location of potential temporary activation (food vans) and food outlet options in the Northern Parkland.



What you need to know

The Placemaking Mooloolaba Master Plan, endorsed by council in 2015, provides for access to food and drink in the Northern Parkland. This was called the 'Cove Kiosk' on the Master Plan and is shown as a permanent structure on the endorsed Plan.

However, as some time has passed, Council would like to understand current community views about what type of food and drink outlets should be available in this part of the Foreshore. And, if food and drink in this location is still important to the community.

Page 2 of 4

Phase One 'Have your Say': Engagement activities — Have your Say survey (continued)

Q3: Firstly, have you visited the Northern Parkland (i.e. the new boardwalk, viewing platform and grassy area) since late last year?

- □ I don't know where Northern Parkland is located
- I have not visited the Northern Parkland
- I plan to visit the Northern Parkland in the future
- □ I have visited the Northern Parkland a few times
- □ I have visited the Northern Parkland more than a few times

Food and drink options in the Northern Parkland

Please now think about what type of outlet the food and drink would be delivered from (e.g. a temporary truck, or a built structure). Please select to what extent you agree or disagree with each option.

Q4: Thinking about the food and drink outlet options for the Northern Parkland I would like to see access to:

	Strongly disagree	Disagree	In between	Agree	Strongly agree	Not sure / undecided
Pop up food truck – one to two food trucks, changed from time to time, on a temporary permit basis						
A kiosk (i.e. the current approved Cove Kiosk) – a permanent structure serving takeaway pre-packaged food and drinks						
A café – a permanent structure serving dine in or takeaway food and drinks						
A licensed café – a permanent structure serving dine in or takeaway food, drinks and alcohol with kitchen and toilets.						

Q5: Overall, how important is access to food and drinks in the Northern Parkland area?

- Not at all important
- Not important
- Somewhat important
- Important
- Very important
- Not sure/undecided

Your comments

Q6: Do you have any comments or further contributions you would like to make? (please specify below)

Page 3 of 4

Please attach additional paper, if more space is required for your comment.

Phase One 'Have your Say': Engagement activities — Have your Say survey (continued)

This	information is only	collected to	assist us in	working o	ut that we	have a mix	of views fro	m Parkland	l users.
Q7:	What best describ	es your pla	ace of resid	ence or in	terest in I	looloolab	a Foreshore	?	
	live elsewhere on f am a resident of M work in Mooloolab own a business in live elsewhere in A Other (please descr	ooloolaba a Mooloolaba ustralia and	am visiting l		-	ooloolaba			
Q8:	Gender								
	Female Male Non binary Prefer to self descri	be:							
Q9:	Age group								
	Jnder 18 years 18 - 35 years 36 - 55 years 56 - 65 years 56 - 75 years 76 years or older								
010): Are you willing t	o choro uit	hus if you	2010 0011	abycical :-	nnairman	c?		
	Visual (eyesight) Auditory (hearing) Motor (i.e. the ability Cognitive / learning N/A I don't have any Other (please speci	ability disabilities							
Q11	: Do you use any	of the follow	vina device	s to assis	t vou or v	our familv	in moving	around?	
	Pram or stroller Wheelie walker Wheelchair Walking stick Smart cane for visu. None		-		, you or y				
	assist us with qual our survey respons		please prov	vide furth	er details.	Your perso	nal details v	rill not be re	etained or linke
Las Em	st Name (required) st Name (required) ail (required) one number								
Pos	stcode								
	uld you like to reco time.	eive update	s on the Mo	oloolaba	Foreshore	e Revitalis	ation projec	t? You ma	y unsubscribe a
(

Phase One 'Have your Say': Engagement activities — Photos from drop-in events



Phase One 'Have your Say': Engagement activities — Photos from drop-in events



Phase One 'Have your Say': Promotional materials

Appendix B

- Adverts
 Phase One engagement poster
 Email to Mooloolaba Foreshore Revitalisation project subscribers
 - Mooloolaba Foreshore Revitalisation construction

Phase One 'Have your Say': Promotional materials — Adverts





Phase One 'Have your Say': Promotional materials — Phase One engagement poster



Phase One 'Have your Say': Promotional materials — Community update newsletter



The first stage of the Mooloolaba Foreshore Revitalisation project is nearing completion with the Northern Parkland set to be unveiled in July.

Sunshine Coast Council is now seeking community input on two elements of the foreshore masterplan ahead of future works.

Stage One: Northern Parkland – opening soon!

The \$16 million Northern Parkland is a joint initiative between Sunshine Coast Council and the Queensland Government. It includes:

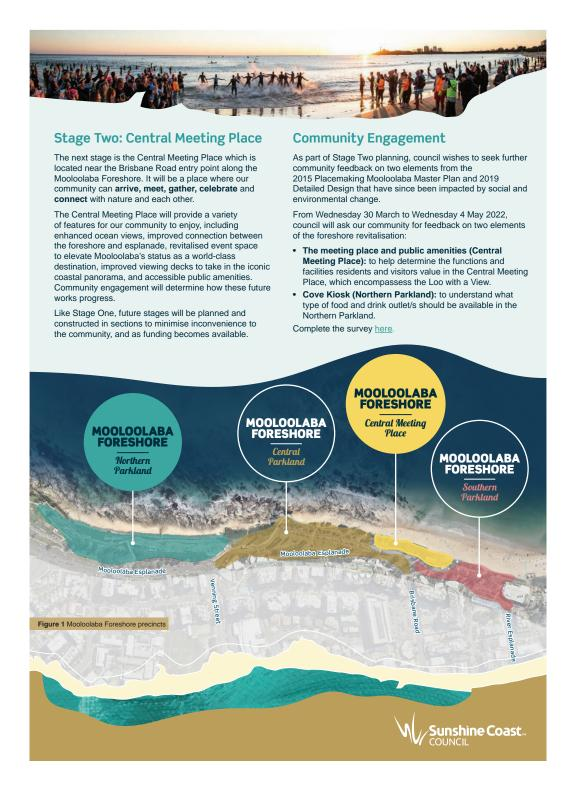
- a new 200-metre-long accessible boardwalk and viewing platform
- open grass spaces to picnic, play ball, or host weddings and entertainment events
- new beach access points
- sheltered barbecues and dining tables
- state-of-the-art Adventure Playground
- new public amenities offering People with Disability access and ambulant facilities
- upgraded seawall to protect our foreshore
- · accessible pathways and public seating
- SmartCity technology
- more than 120 new trees and 10,000 new plants.

Construction is expected to be completed in June (weather permitting) ahead of a community celebration planned for July 2022.


Subscribe to the project <u>webpage</u> for further updates on construction progress and opening events.



Phase One 'Have your Say': Promotional materials — Community update newsletter



Phase One 'Have your Say': Promotional materials — Community update newsletter



Loo with a View update

Constructed in 1997*, the Loo with a View is located on Mooloolaba's central foreshore. It includes toilets and showers, public seating, viewing and event decks and local artwork.

Recent independent engineering and access assessments have revealed that the ageing Loo with a View building does not meet current Universal Access (People with Disability Access) requirements, or modern sustainable building design standards, and is subject to the escalating impacts of climate change.

To meet modern building design standards and Universal Access requirements, refurbishment of the existing facility will require significant redesign.

*Project designers included architectural firm Clare Design (architects Kerry and Lindsay Clare) and John Mongard Landscape Architects (and scape architect) then Managerd with entrit buttings but various a driver Improving accessibility and inclusivity across our region is a high priority for council. The existing Loo with a View building cannot be easily accessed by all.

For these reasons, the Central Meeting Place area has been prioritised for the next stage of construction, and council is exploring options for the Loo's future. This may include refurbishment, building new or some other option highlighted through the engagement process. These options will be presented back to the community for further feedback later in the year.

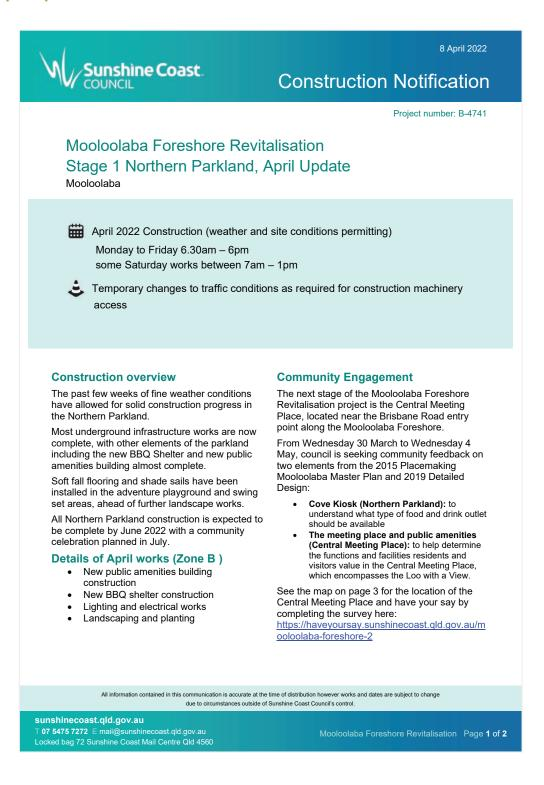
How to stay updated

For more information please visit council's project webpage sunshinecoast.qld.gov.au/mfr.

To register for updates including future community engagement please email your name and email address to mfr@sunshinecoast.qld.gov.au



Phase One 'Have your Say': Promotional materials — Mooloolaba Foreshore Revitalisation construction notification — April update



Phase One 'Have your Say': Promotional materials — Mooloolaba Foreshore Revitalisation construction notification — April update

Contact the project team

mfr@sunshinecoast.qld.gov.au

For any questions about these works, contact council's customer service team on (07) 5475 7272 (Monday to Friday 8.15am – 5pm) or email



Figure 1 New swing set being installed prior to shade sail installation


Figure 2 New public amenities building in the Northern Parkland - landscaping to come



Figure 3 New beach stairs, BBQ Shelter and Public Amenities building under construction



Phase One 'Have your Say': Promotional materials — Mooloolaba Foreshore Revitalisation construction notification — April update





Sunshine Coast. Our region. COUNCIL Our region. Healthy. Smart. Creative.

Related Report / Additional Information Request

Meeting:	Ordinary Meeting	Ordinary Meeting Date:				
Requesting Councillor:	Cr Natoli					
Item:	Mooloolaba Foreshore Revitalisation Stage 2 Central Meeting Place					
Circulation	24/1/2023					
Officer (title):	Principal Urban Design	Approving GE (titl	Group Executive e): Liveability & Natural Assets			

In response to a question raised by Councillor Natoli, please note the following additional information for your consideration.

Question:

Please provide visualisations from in front of the businesses along the Mooloolaba Esplanade.

Response:

The attached images were presented to the community as part of the Phase Three community engagement collateral from 28 September to 25 October 2022.

They provide visualisations from in front of the following buildings and businesses:

- View 4 Mantra Zanzibar Mooloolaba and Syrenuse Apartments Mooloolaba
- View 5 Augello's Restaurant (at end of Brisbane Road)

A further view is being prepared in front of Peninsula Beachfront Resort to be available prior to the Council Ordinary Meeting.

24/1/23 Update:

Additional View 7 provided in front of Peninsula Beachfront Resort a requested

Refer attached process for approval and return to Meeting Management for distribution.

Sunshine Coast Council : Effective 12 October 2020 : Version 1

Form 5

